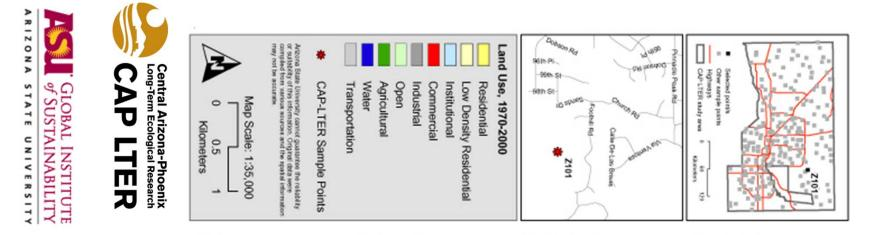
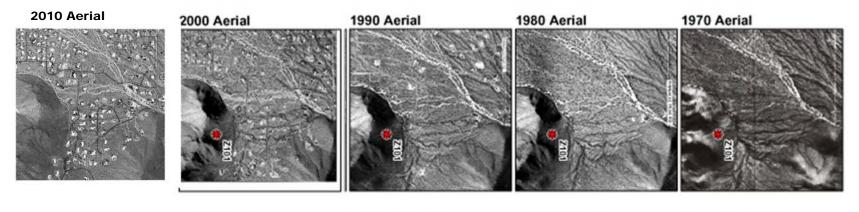
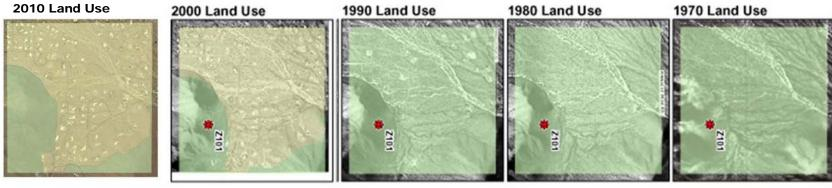
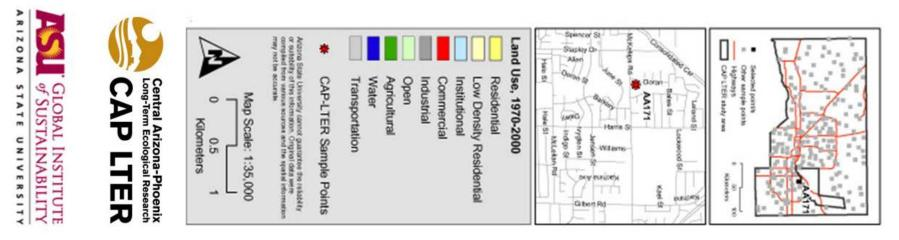
# Historical Aerial Photographs


- These slides are aerial photographs taken at 5 different location across the Phoenix metropolitan area.
- Slides 2-6 show the photographs in sequence with associated dates and land use changes. Do not share with students until they have completed the lesson. Students can compare how they categorized the land use vs. a professional geographer















2000 Land Use

AA171








1980 Land Use

1970 Land Use



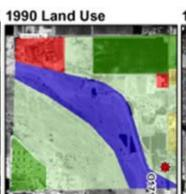


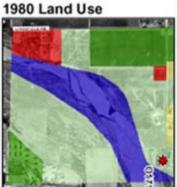


2010 Land Use

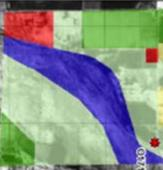




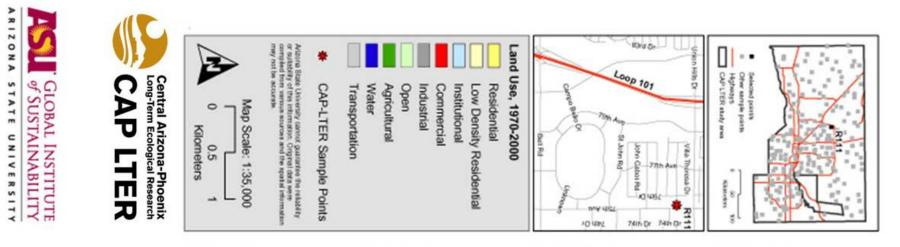





1970 Land Use



.






2010 Land Use





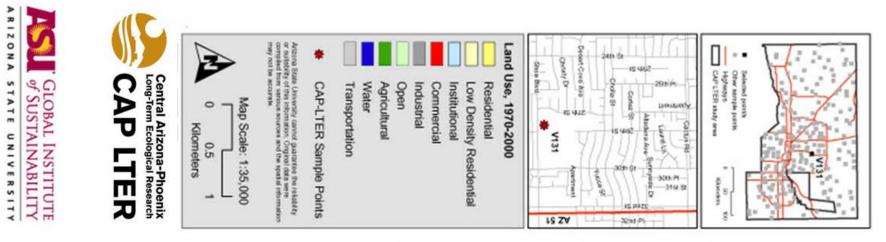







\* 3







#### 2010 Land Use



I.























































































#### Union Hills and 75th Ave.





























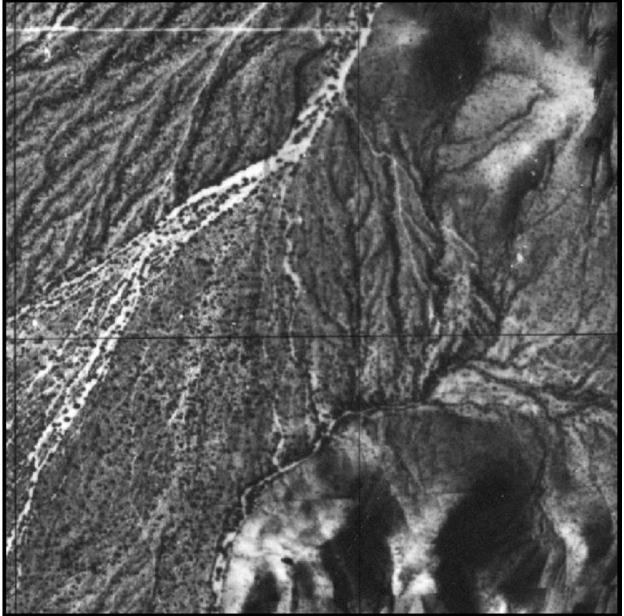








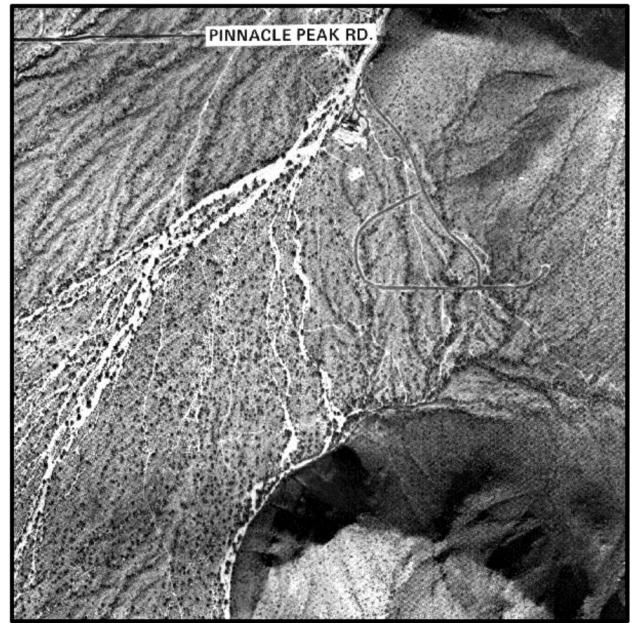
#### Pinnacle Peak Rd and 98th St.







Pinnacle Peak Rd and 98th St.







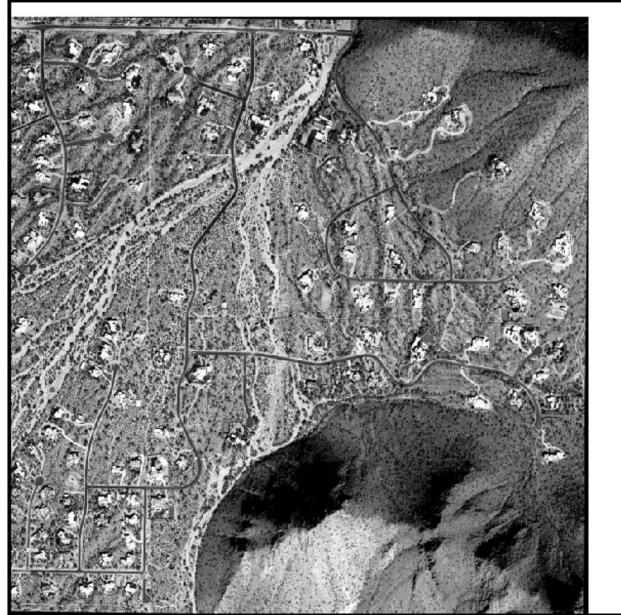
#### Pinnacle Peak Rd and 98th St.







#### Pinnacle Peak Rd. and 98th St.







Pinnacle Peak Rd. and 98<sup>th</sup> St.





